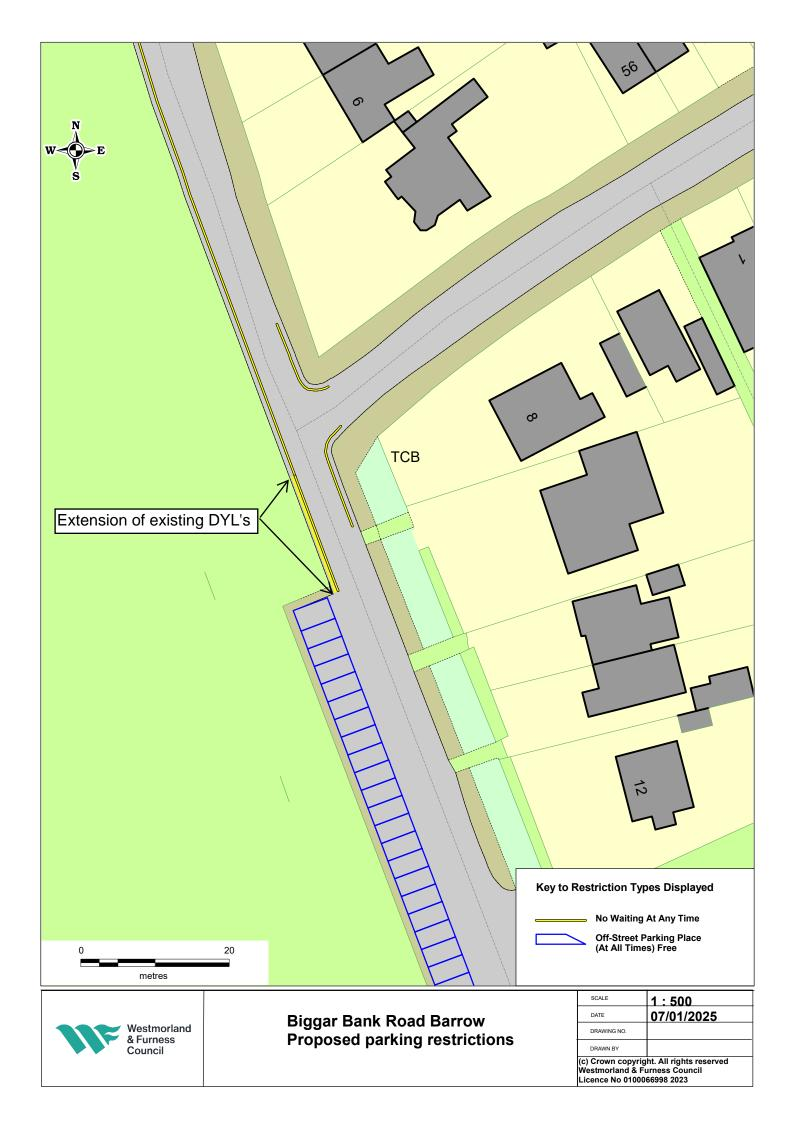


Westmorland & Furness Council

Biggar Bank Road Barrow Existing parking restrictions

SCALE	1:500
DATE	10/02/2025
DRAWING NO.	
DRAWN BY	







Headland Rise Barrow Existing parking restrictions

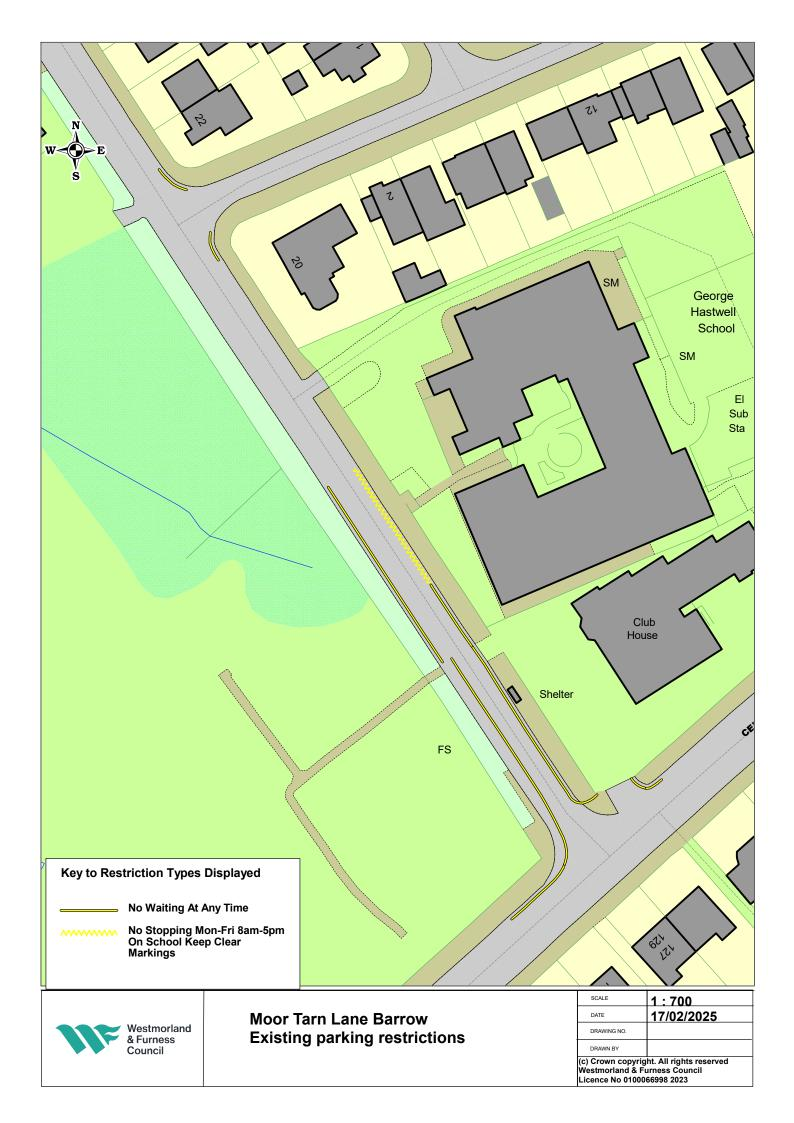
SCALE	1:500
DATE	17/02/2025
DRAWING NO.	
DRAWN BY	
(c) Crown convrig	ht All rights reserved

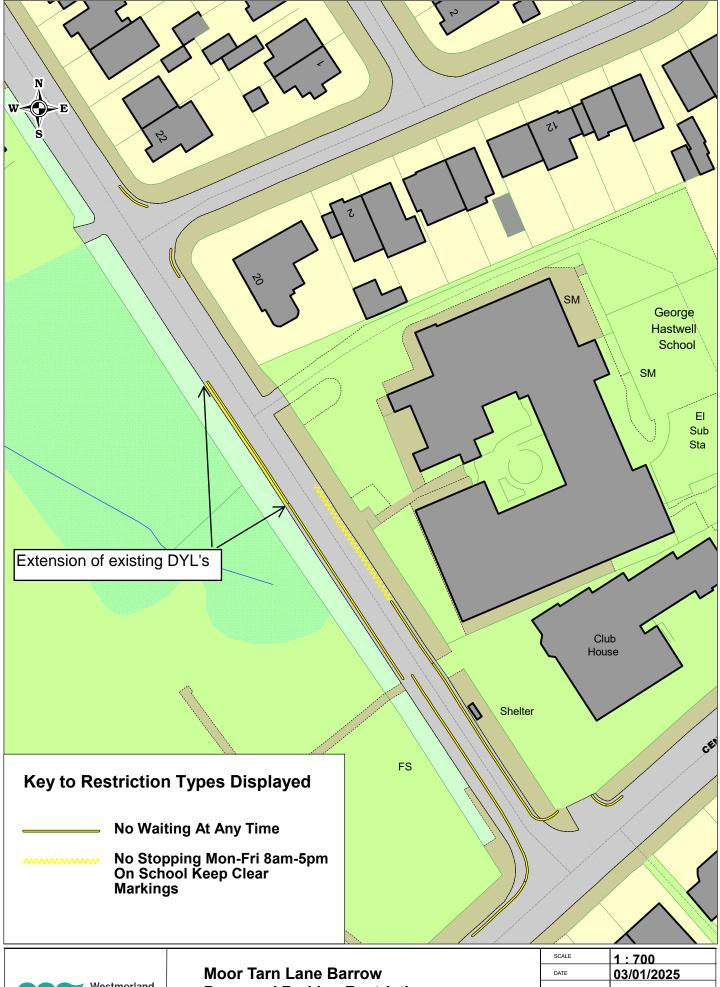




Headland Rise Barrow Proposed parking restriction

SCALE	1:500
DATE	07/01/2025
DRAWING NO.	
DRAWN BY	
(c) Crown copyrig	ht. All rights reserved





Westmorland & Furness Council

Proposed Parking Restriction

SCALE	1:700
DATE	03/01/2025
DRAWING NO.	
DRAWN BY	





Park Lane Barrow Existing parking restrictions

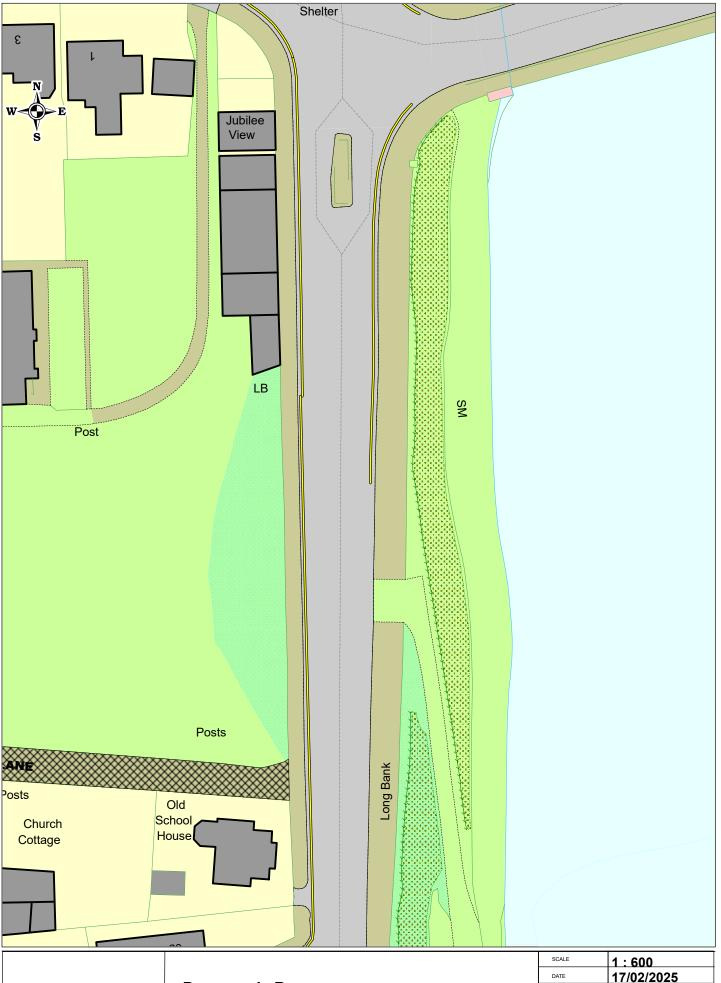
SCALE	1:800
DATE	16/05/2025
DRAWING NO.	
DRAWN BY	
(a) Crown convrig	ht All righte recorved





Park Lane Barrow Proposed Revocation

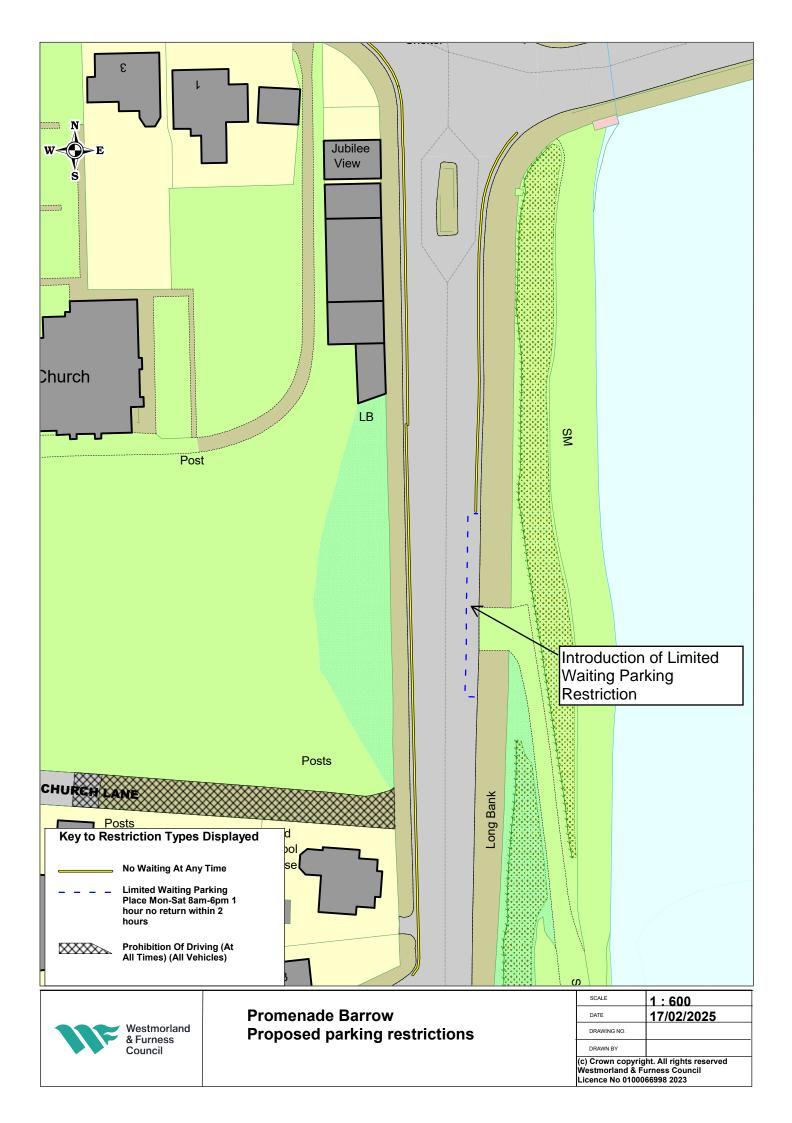
SCALE	1:800
DATE	16/05/2025
DRAWING No.	
DRAWN BY	



Westmorland & Furness Council

Promenade Barrow Existing parking restrictions

SCALE	1:600
DATE	17/02/2025
DRAWING NO.	
DRAWN BY	

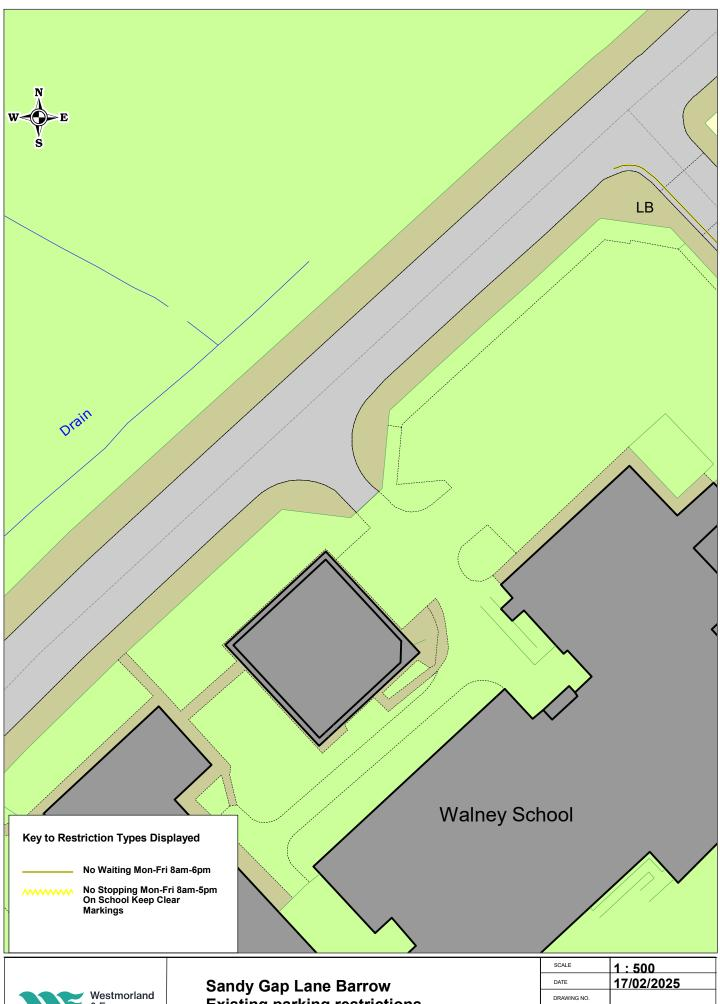






Park Lane Barrow
Proposed parking restrictions

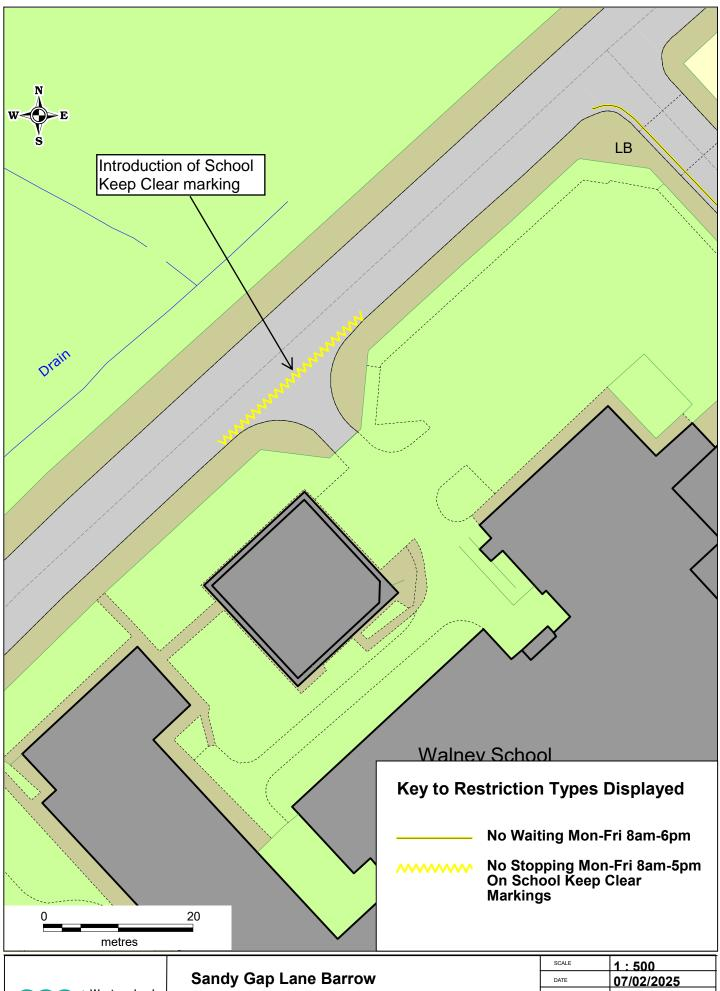
SCALE	1:800
DATE	16/05/2025
DRAWING NO.	
DRAWN BY	
(c) Crown convrig	ht All rights reserved





Sandy Gap Lane Barrow Existing parking restrictions

SCALE	1:500
DATE	17/02/2025
DRAWING NO.	
DRAWN BY	





Proposed parking restrictions

SCALE	1:500
DATE	07/02/2025
DRAWING NO.	
DRAWN BY	





Windrush Crescent Barrow Existing parking restrictions

SCALE	1:600
DATE	17/02/2025
DRAWING No.	
DRAWN BY	





Windrush Crescent Barrow Proposed parking restriction

SCALE	1:600
DATE	07/01/2025
DRAWING No.	
DRAWN BY	
a) Cuarro a a municipal A II viciba	